Appendix G Air Quality Monitoring Results

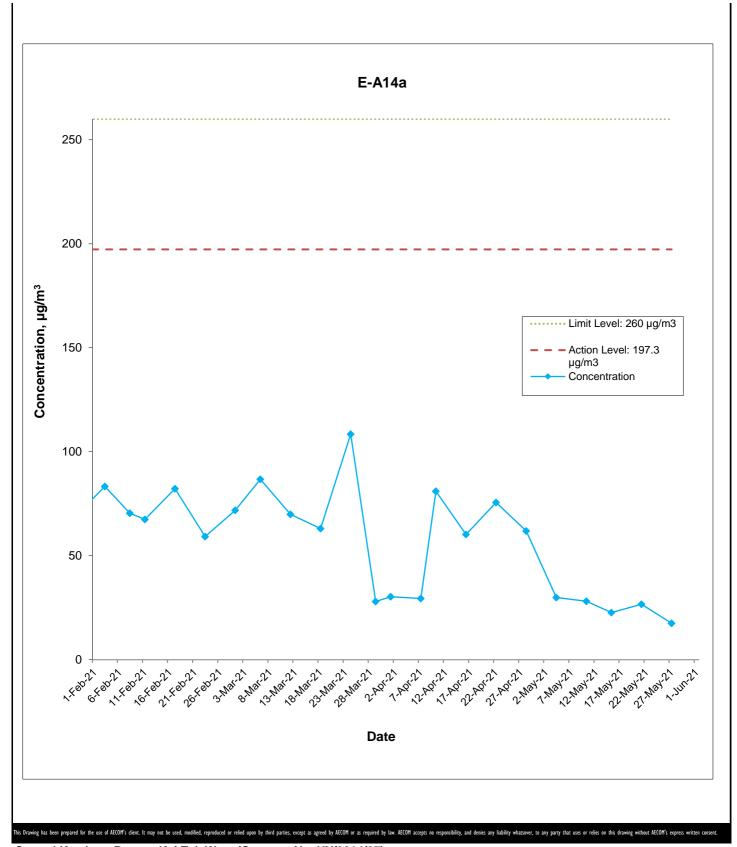
24-hour TSP Monitoring Results at Station E-A14a (Block B, Merit Industrial Centre)

	Weather	Air	Atmospheric Flow Rate (m³/min.)		Av. flow	Total vol.	l. Filter Weight (g)		Particulate	Elapse Time		Sampling	Conc.	
Date	Condition	Temp. (°C)	Pressure (hPa)	Initial	Final	(m³/min)	(m ³)	Initial	Final	weight(g)	Initial	Final	Time(hrs.)	(µg/m³)
4-May-21	Sunny	26.6	1011.1	1.34	1.34	1.34	1925.3	2.6657	2.7233	0.0576	11154.34	11178.34	24.00	29.9
10-May-21	Sunny	28.4	1008.8	1.34	1.34	1.34	1925.3	2.6704	2.7246	0.0542	11178.34	11202.34	24.00	28.2
15-May-21	Sunny	29.9	1009.0	1.34	1.34	1.34	1925.3	2.6402	2.6839	0.0437	11202.34	11226.34	24.00	22.7
21-May-21	Sunny	30.7	1007.8	1.34	1.34	1.34	1925.3	2.6613	2.7127	0.0514	11226.34	11250.34	24.00	26.7
27-May-21	Sunny	30.3	1009.6	1.34	1.34	1.34	1925.3	2.7814	2.8151	0.0337	11250.34	11274.34	24.00	17.5
													Average	25.0
													Minimum	17.5
													Maximum	29.9

Appendix G Air Quality Monitoring Results

1-hour TSP Monitoring Results at Station E-A14a (Block B, Merit Industrial Centre)

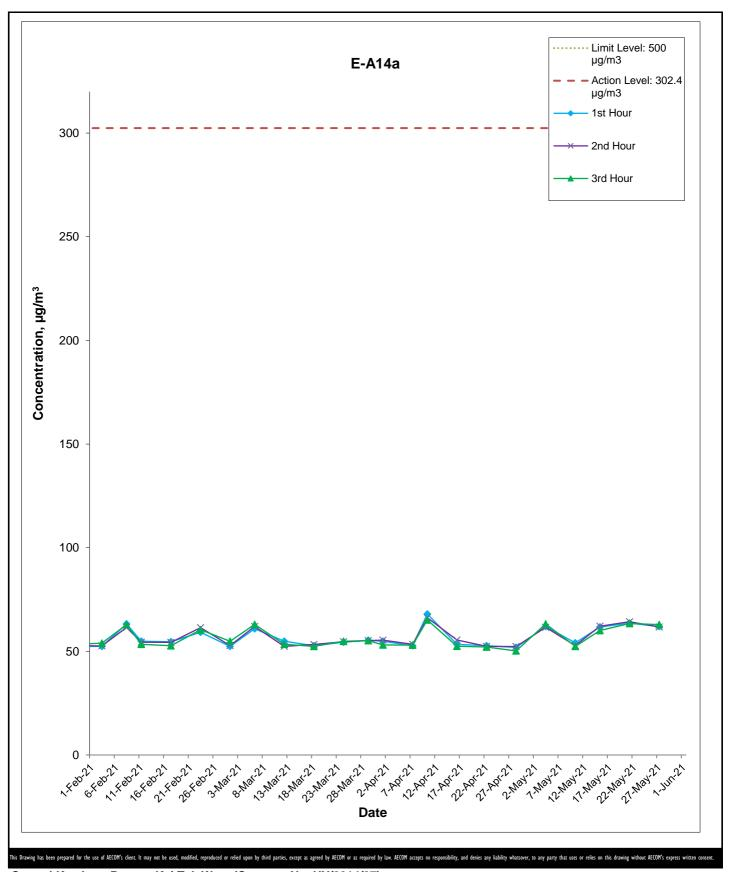
	Start		1st Hour	2nd Hour	3rd Hour
	Time	Weather	Conc.	Conc.	Conc.
Date	(hh:mm)	Condition	(µg/m³)	(µg/m³)	(µg/m³)
4-May-21	11:10	Sunny	62.0	61.6	63.2
10-May-21	10:05	Sunny	54.1	52.8	52.4
15-May-21	14:05	Sunny	61.7	62.1	60.0
21-May-21	13:05	Sunny	63.6	64.3	63.4
27-May-21	11:00	Sunny	62.0	61.7	62.9
				Average	60.5
				Min	52.4
				Max	64.3



Central Kowloon Route - Kai Tak West (Contract No. HY/2014/07)



Date: June 2021 Appendix G



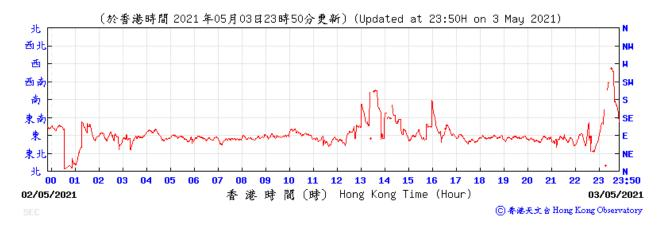
Central Kowloon Route - Kai Tak West (Contract No. HY/2014/07)

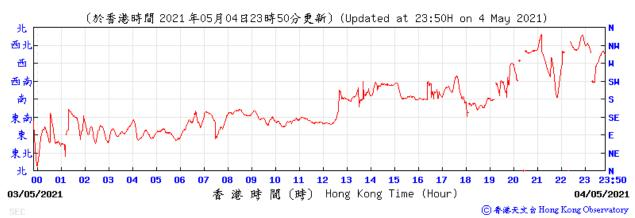


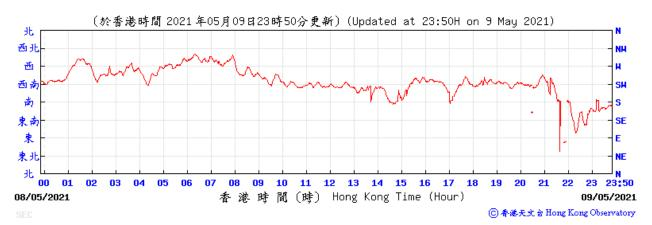
Graphical Presentation of Impact 1-hour TSP Monitoring Results

Date: June 2021 Appendix G

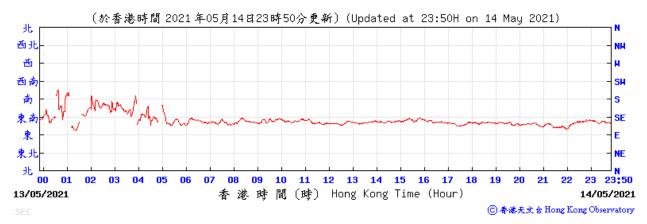
Data of Wind Direction Extracted from Kai Tak Wind Station of the Hong Kong Observatory









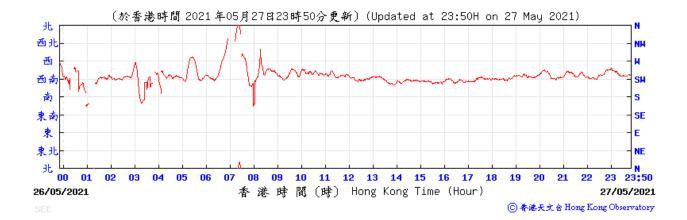












Data of Wind Speed Extracted from Kai Tak Wind Station of the Hong Kong Observatory











